

EA Secretariat

75 avenue Parmentier F- 75447 PARIS CEDEX 11 Tel: +33 (0)1 40 21 24 62/63/64/65



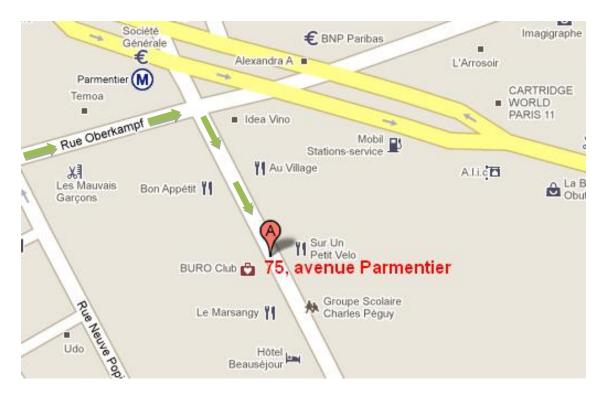


Oberkampf



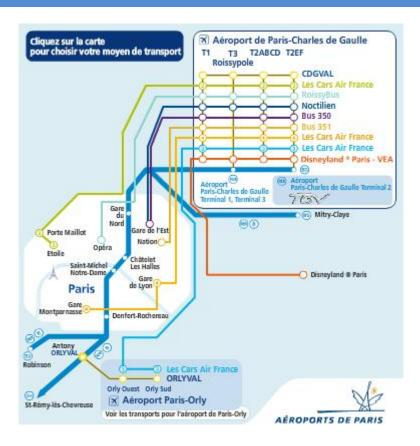
Parmentier





HOW TO REACH THE EA SECRETARIAT:

From Roissy Charles de Gaulle Airport :



1. By RER B

The station « Aéroport Charles de Gaulle 1 » serves terminals 1 and 3. The station «Aéroport Charles de Gaulle 2 - TGV» serves terminals 2 ABCDEF and G. Terminal 2G is connected to terminal 2C (entrance 4) by the free N2 shuttle (average journey time: 15 minutes).

Take RER B to the station *Gare du Nord*, then line 5 (metro) direction *Place datalie* to the station *Oberkampf* (exit *Rue Oberkampf*) and follow as indicated on the map on page 1.

You can also change at *République* and take the line 3 direction *Gallieni* to the station *Parmentier*.

2. By Roissybus shuttle

The Roissybus provides a link between Paris-Charles de Gaulle and *Opéra* in the heart of the city (see map with red dot below).

Stops for Roissybus at Paris-Charles de Gaulle:

- Terminals 2A, 2C, 2E-2F, 2D, 2B, 3 and 1
- Terminal 2G is linked to terminal 2C (entrance 4) by the free N2 shuttle (average journey time: 15 minutes).

When arrived at the Roissybus terminus (11, rue Scribe: see red dot) õ



õ go to the metro station *Opéra* through rue Auber and *Place de lppéra*. Take the metro line 9 direction *Gallieni* to *Parmentier*, the EA Secretariat is at about 5 minutes.

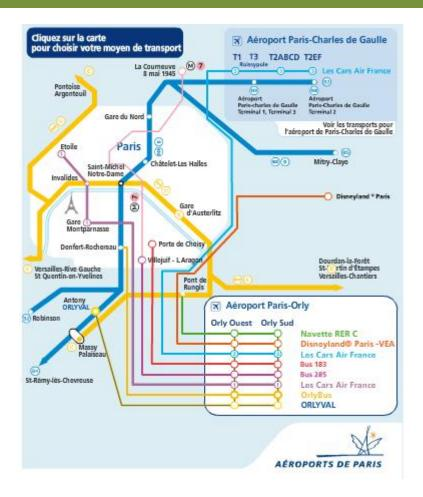
3. By Air France Coaches

You can pick them in front of:

- Terminal 1 Gate 34 at the Arrivals level
- Terminal B Gate 6
- Terminal D Gate 6
- Terminal E and F at the Concourse level Gate 3.

You can buy your ticket directly from the driver and get off at *Gare de Lyon* bus stop. Then, take the line 1 direction *La Défense* and change at *Bastille* for the line 5 direction *Bobigny Pablo Picasso* to *Oberkampf* station (exit Rue Oberkampf) and follow as indicated on the map (on page 1).

From Orly Airport



1. By ORLYVAL service train

You can take the automatic train line ORLYVAL in front of the terminal:

- Orly Sud (South): Gate K, baggage reclaim area,
- Orly Ouest (West): Gate A, level 1

You can buy your ticket at airports ORLYVAL sales desks as well as in RATP/SNCF ticket offices. Take the train to Antony, then get the RER B to *Gare du Nord*, then line 5 (metro) direction *Place datalie* to the station *Oberkampf* (exit Rue Oberkampf) and follow as indicated on the map on page 1.

You can also change at *République* and take the line 3 direction *Gallieni*. Our station is *Parmentier*.

2. By Orlybus

This is a Shuttle bus service between Orly airport and *Place Denfert-Rochereau*. You pick your Orlybus in front of:

- Entrance H at Paris-Orly Sud (South)
- Entrance D (Arrival level) at Paris-Orly West.

Arrived *Place Denfert-Rochereau*, take the metro line 6 direction *Nation* to *Nation* terminus; then line 9 direction *Pont de Sèvres* to *Oberkampf* station (exit Rue Oberkampf) and follow as indicated on the map on page 1.

3. By Air France Cars (Coaches)

Line 1 provides a link to the center of Paris: *Gare Montparnasse*, *Invalides* and *Étoile*. Stops for Les Cars Air France at Paris-Orly are:

- Paris-Orly Sud (South): entrance L
- Paris-Orly Ouest (West): entrance D Arrival level.

From Gare du Nord

Take the metro line 5 direction *Place datalie* to the station *Oberkampf* (exit Rue Oberkampf) and follow as indicated on the map on page 1.

You can also change at République and take line 3 direction Gallieni to Parmetier station.

These are the most popular means of transport. For more information and details, please consult:

http://www.aeroportsdeparis.fr http://www.ratp.fr

Bon voyage!